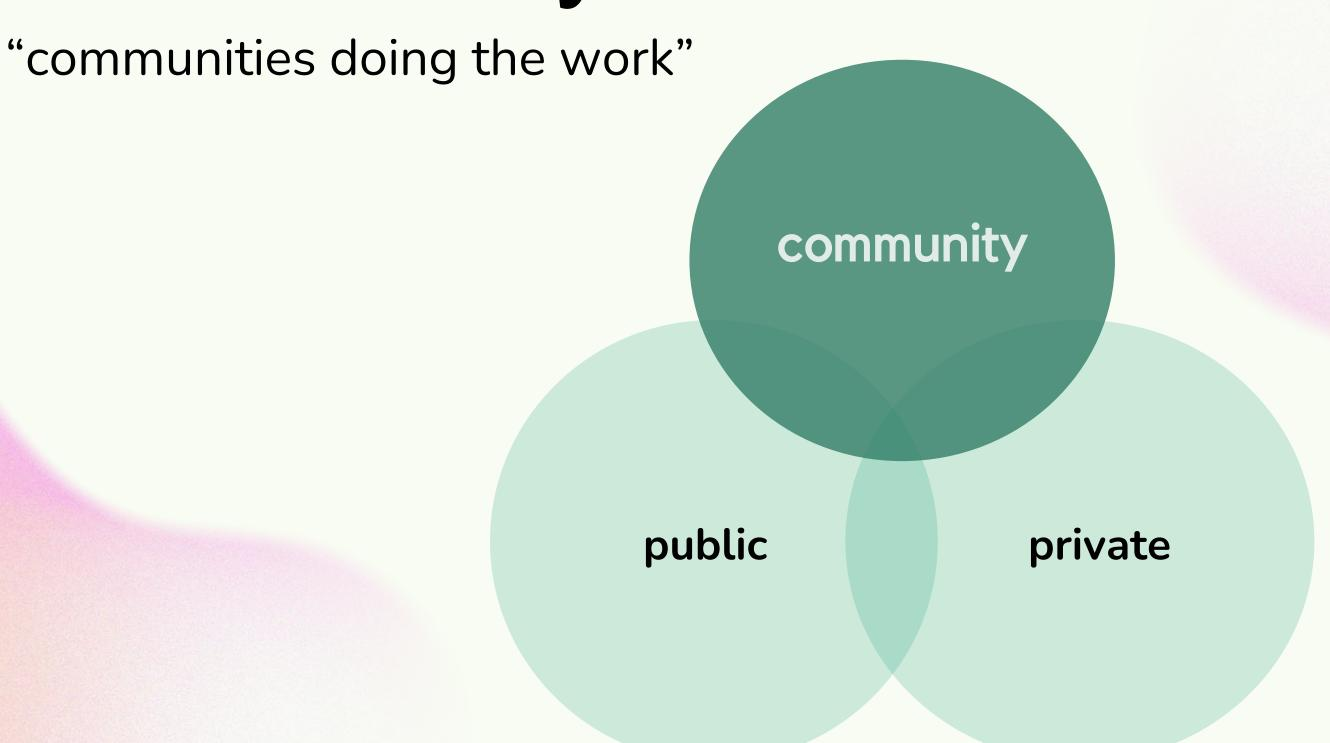
# Mapping Risk and Resilience

Mapping prototype

2024 We the People Convening: Be Bold. Be Change

# Community-focused resilience



# Mapping Risk and Resilience

Provide visibility to the overlap between Washington-based:

Risk

and

Resilience

focus area: community risk & threats

- the WA Health Disparities map
- FEMA Threats to Resilience map

**Equity Analytics** 

#### focus areas: community resilience

- "communities doing the work"
- community economic adaptation to climate
- community-focused "circular" economies

**Traversal Design** 

# Mapping Risk and Resilience

Provide visibility to the overlap between Washington-based:

## Risk

and

#### focus area: community risk & threats

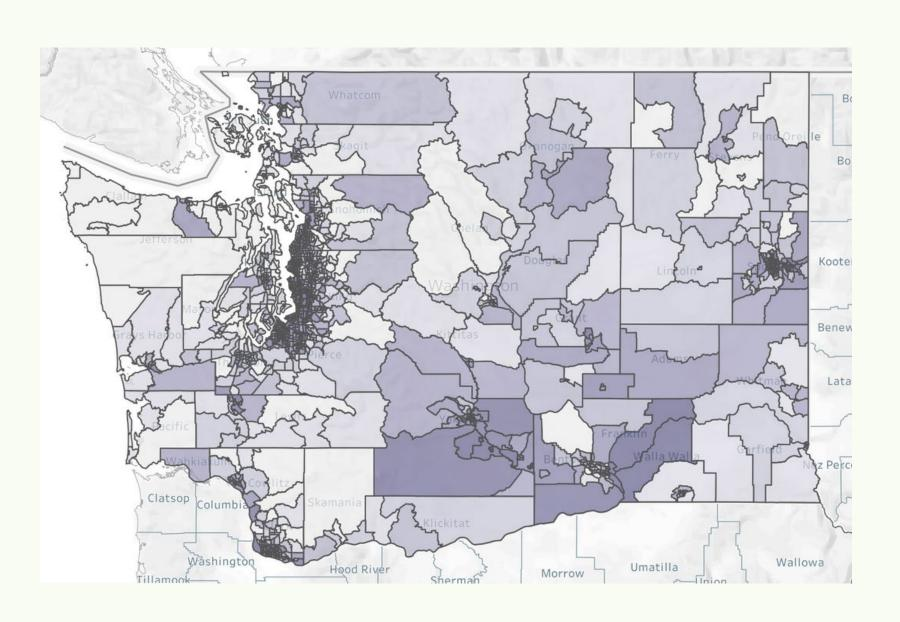
- the WA Health Disparities map
- FEMA Threats to Resilience map

#### **Equity Analytics**

#### focus areas: community resilience

- "communities doing the work"
- community economic adaptation to climate
- community-focused "circular" economies

Traversal Design

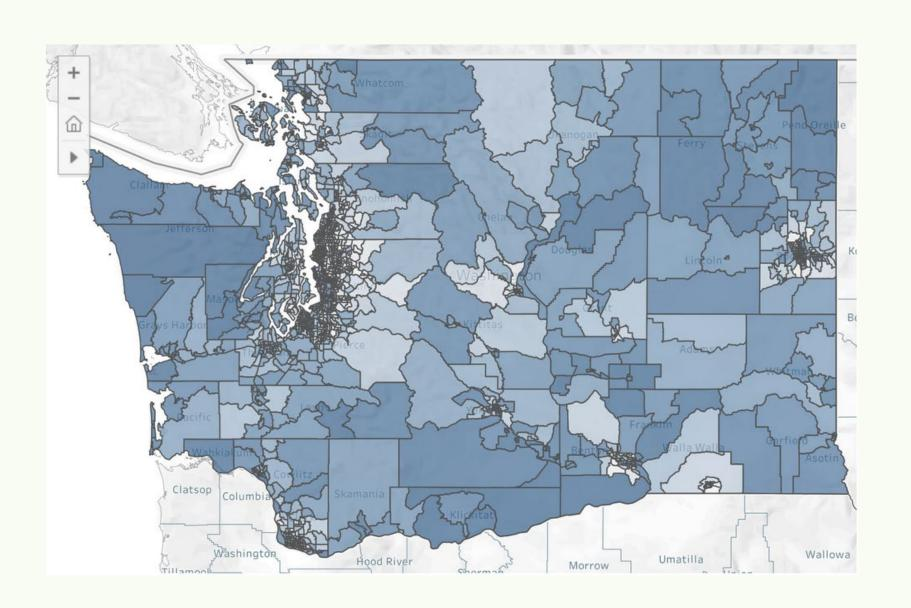


### Environmental Impact on Communities

Washington Department of Health Environmental Health Disparities Map

Higher index (darker color) indicates:

- Higher environmental risk from:
  - pollution burden
  - exposure to toxins
  - other environmental hazards
- More sensitive & vulnerable populations

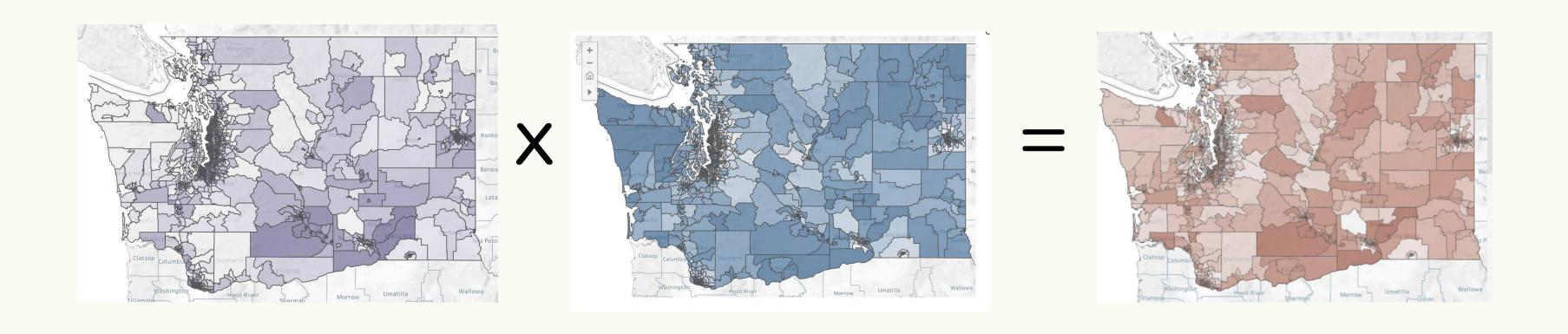


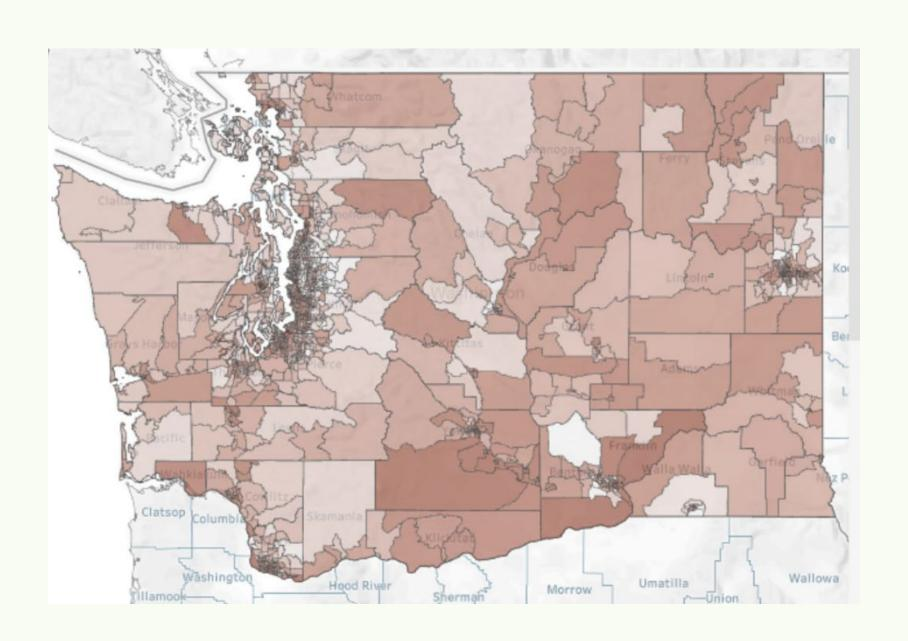
#### Threats to Resilience

FEMA Community Resilience Challenge Index

Higher index (darker color) indicates:

- Factors likely to compromise ability of community to recover from stressors (acute & chronic)
  - Economic
  - Health
  - Social





#### Environmental Health Risk and Threats to Resilience

Choropleth map with census tracts shaded to indicate their percentile rank. The result compares each census tract to all other tracts in Washington State.

More reflective of full experience of communities

Built as an interactive tool to allow

- macro and micro assessment
- interaction with other relevant data

# Mapping Resilience

Provide visibility to the overlap between Washington-based:

Risk

and

Resilience

#### focus area: community risk & threats

- the WA Health Disparities map
- FEMA Threats to Resilience map

#### focus areas: community resilience

- "communities doing the work"
- community economic adaptation to climate
- community-focused "circular" economies

## Mapping Circular Resilience

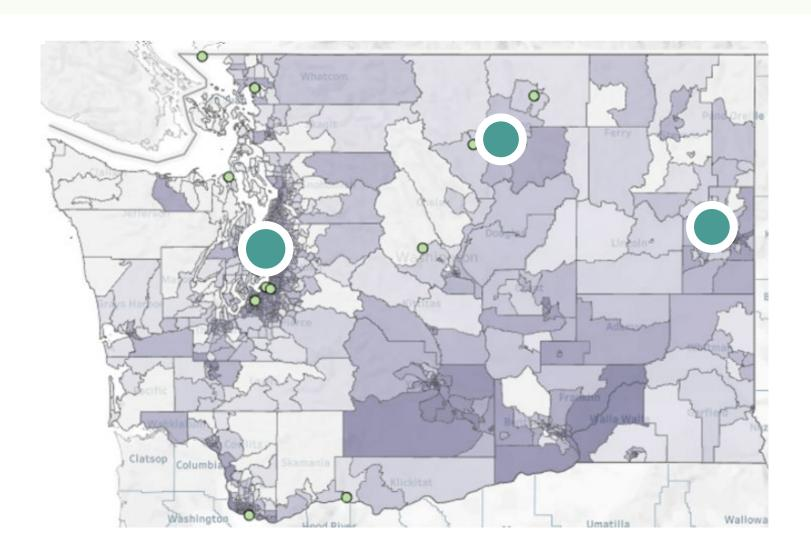
NEXTCYCLE WASHINGTON

Community-focused circular economy + funding and technical support

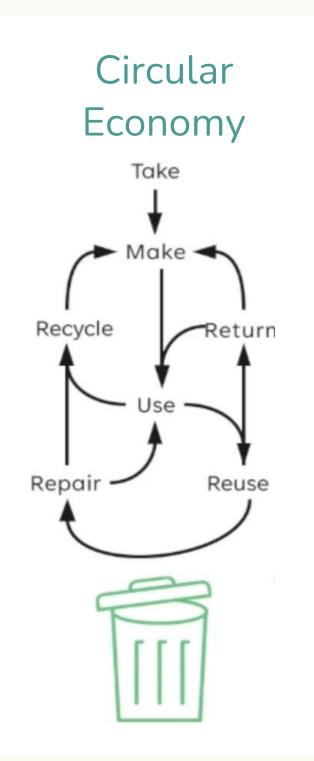
Community repair in NW Washington

Community reuse in central WA

Community-focused deconstruction in eastern WA



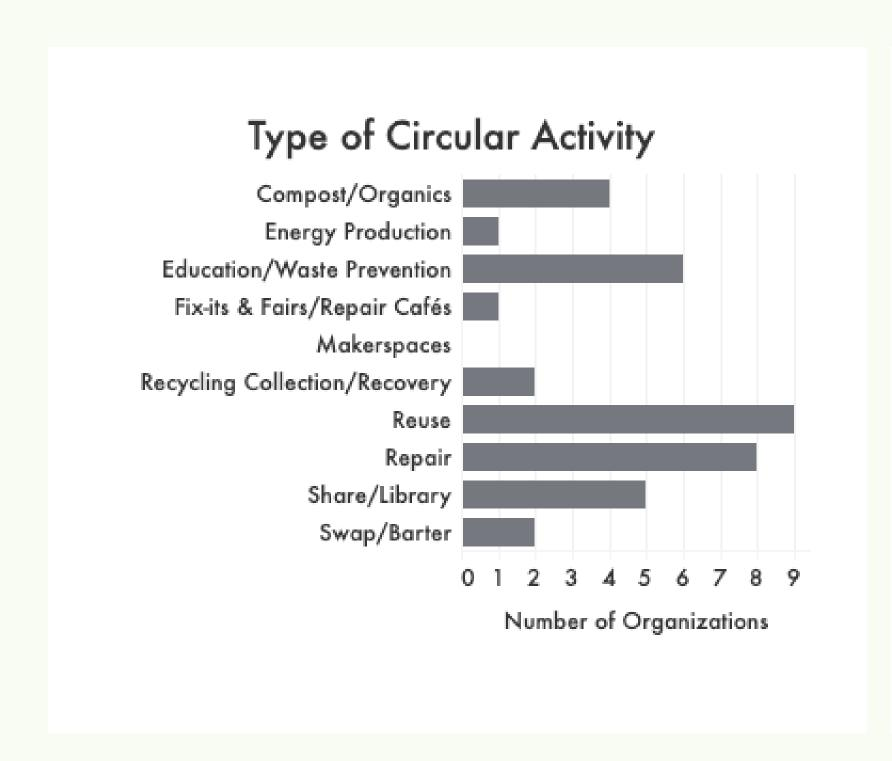
FEMA Risk Percentile		Risk & Resilience Factor
95.2	10	95.2

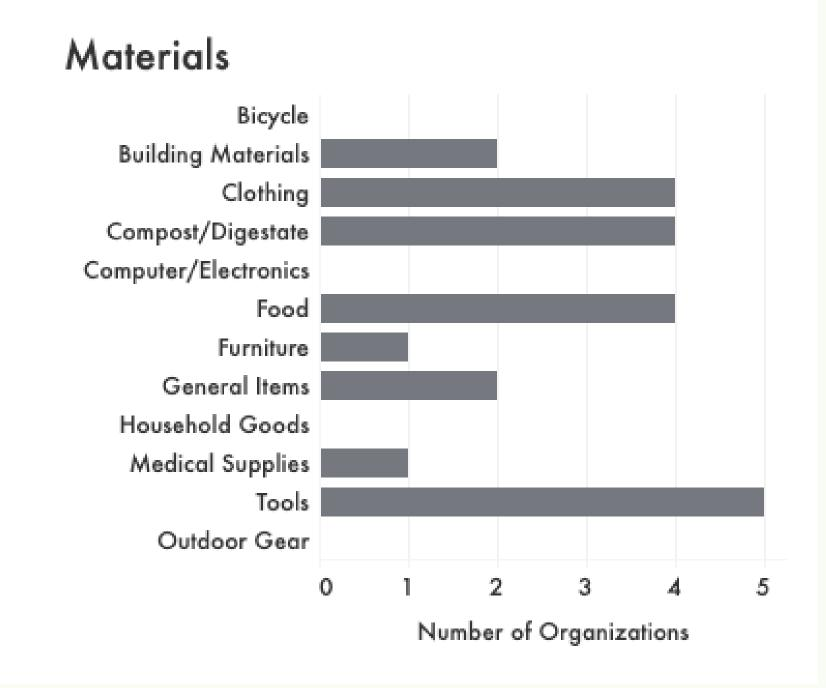


## Mapping Circular Resilience



Community-focused circular economies, building hyper-local resilience





## Findings

data stewardship

Data collection and reporting can do harm if not engaged in thoughtfully

funding visibility

Visualizing funding flows vs community need can highlight funding opportunities

common language

Resilience offers a common language amongst disparate, siloed communities

## Continued Questions

How might we co-design ways to visualize gaps and opportunities of community-focused support?

- Funding and technical support
- Circular economy and beyond

How might we be good data stewards, as this information is sensitive?

- Data privacy concern
- Collaborative story-telling

# Thank you!